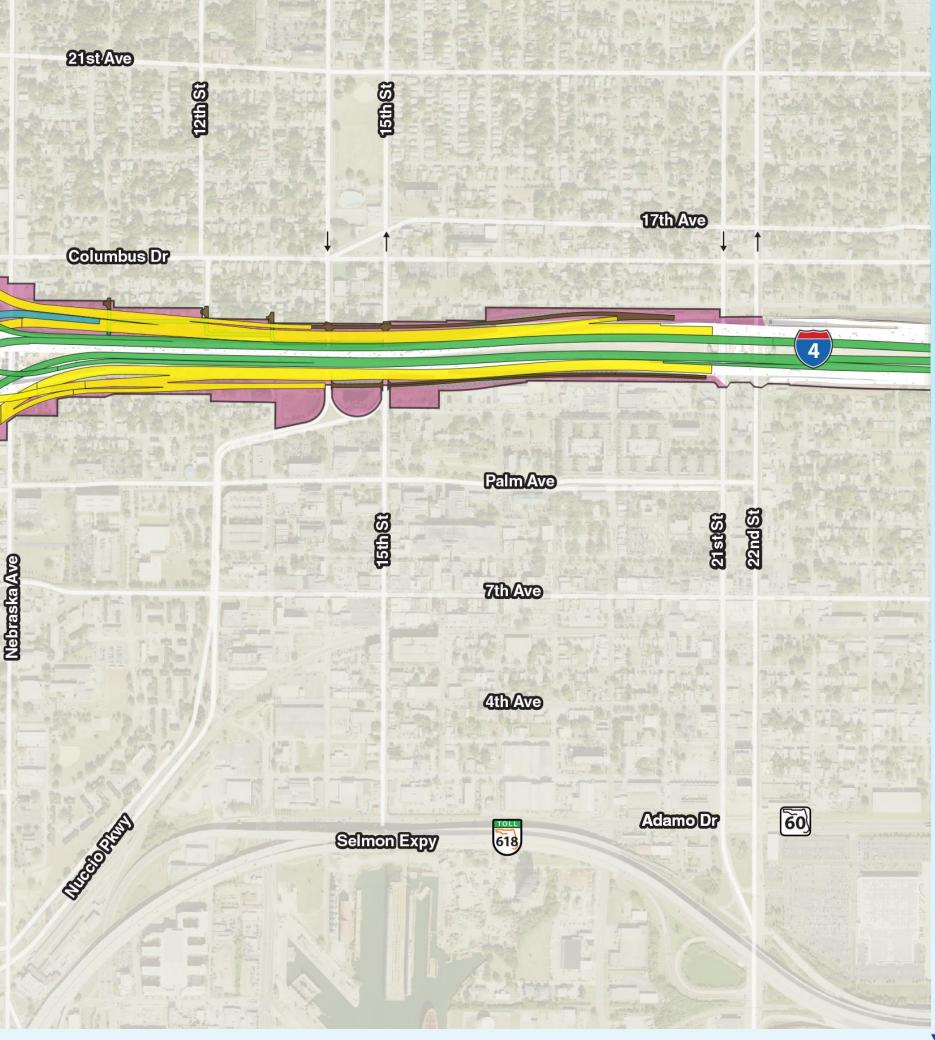


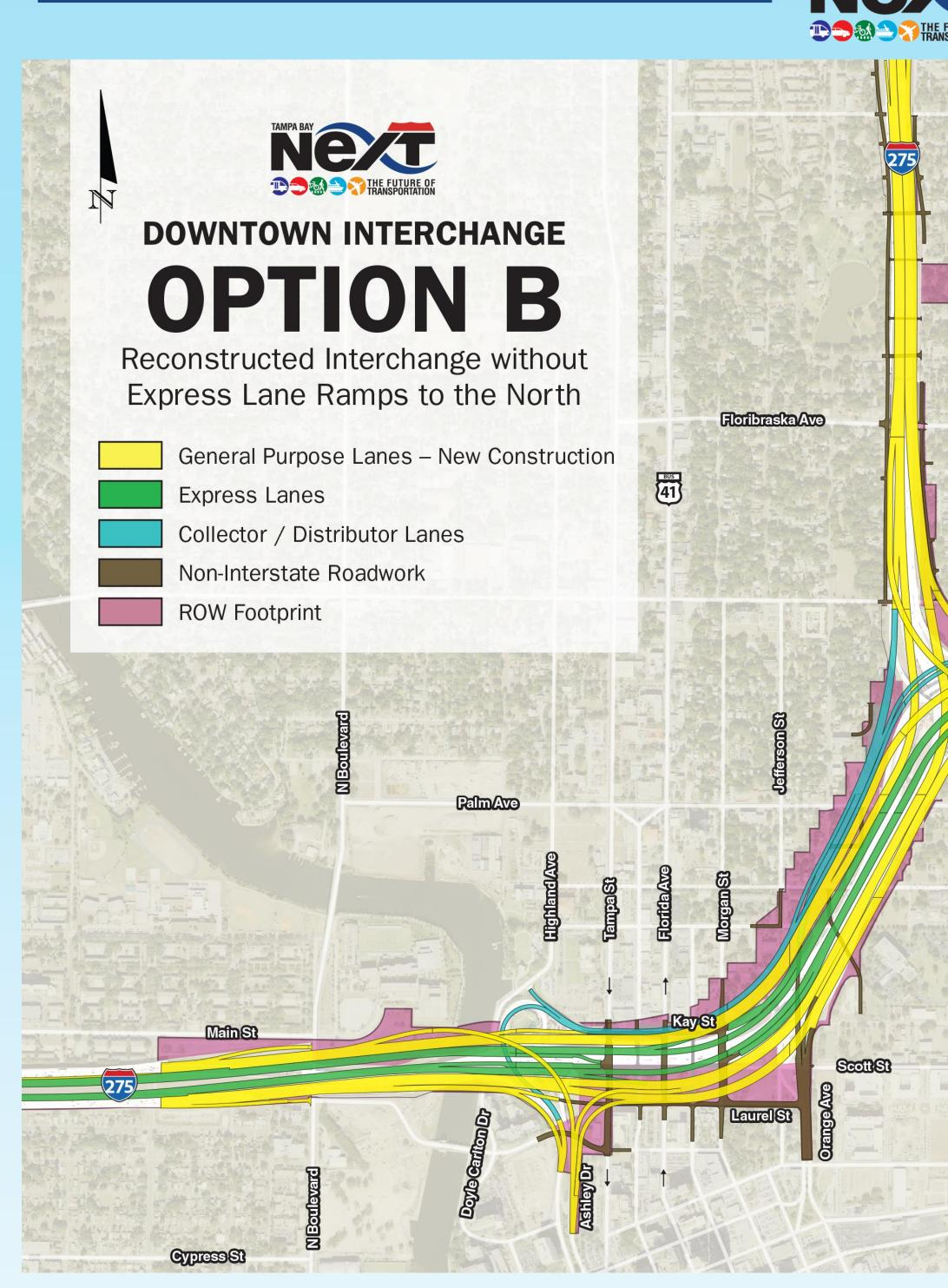


DRAFT: Subject to Change

The approximate Right of Way footprint is based on preliminary review of each concept and is subject to change as concepts are further refined and evaluated. Full evaluation of the concepts, including detailed Right of Way information, is part of the rigorous SEIS process. Concepts will be evaluated throughout 2018 and draft reports and information will be available at the December 2018 public workshop.



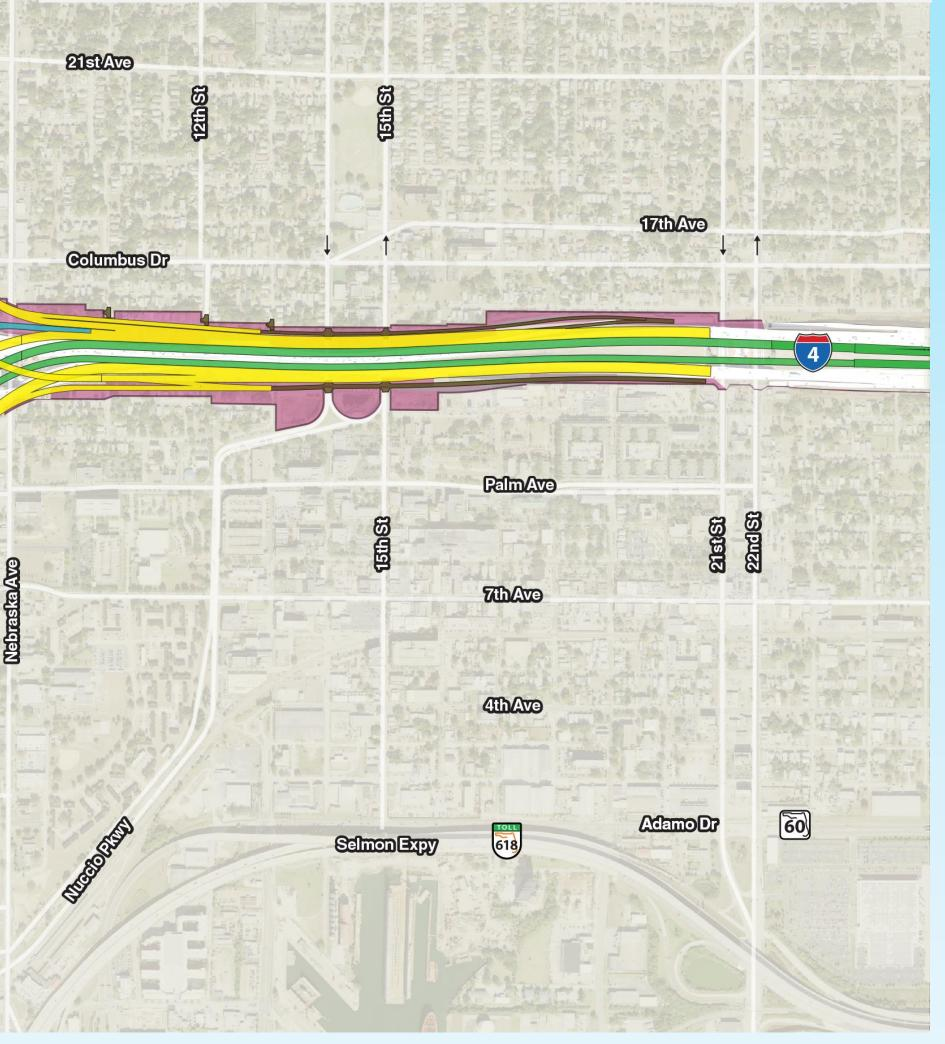






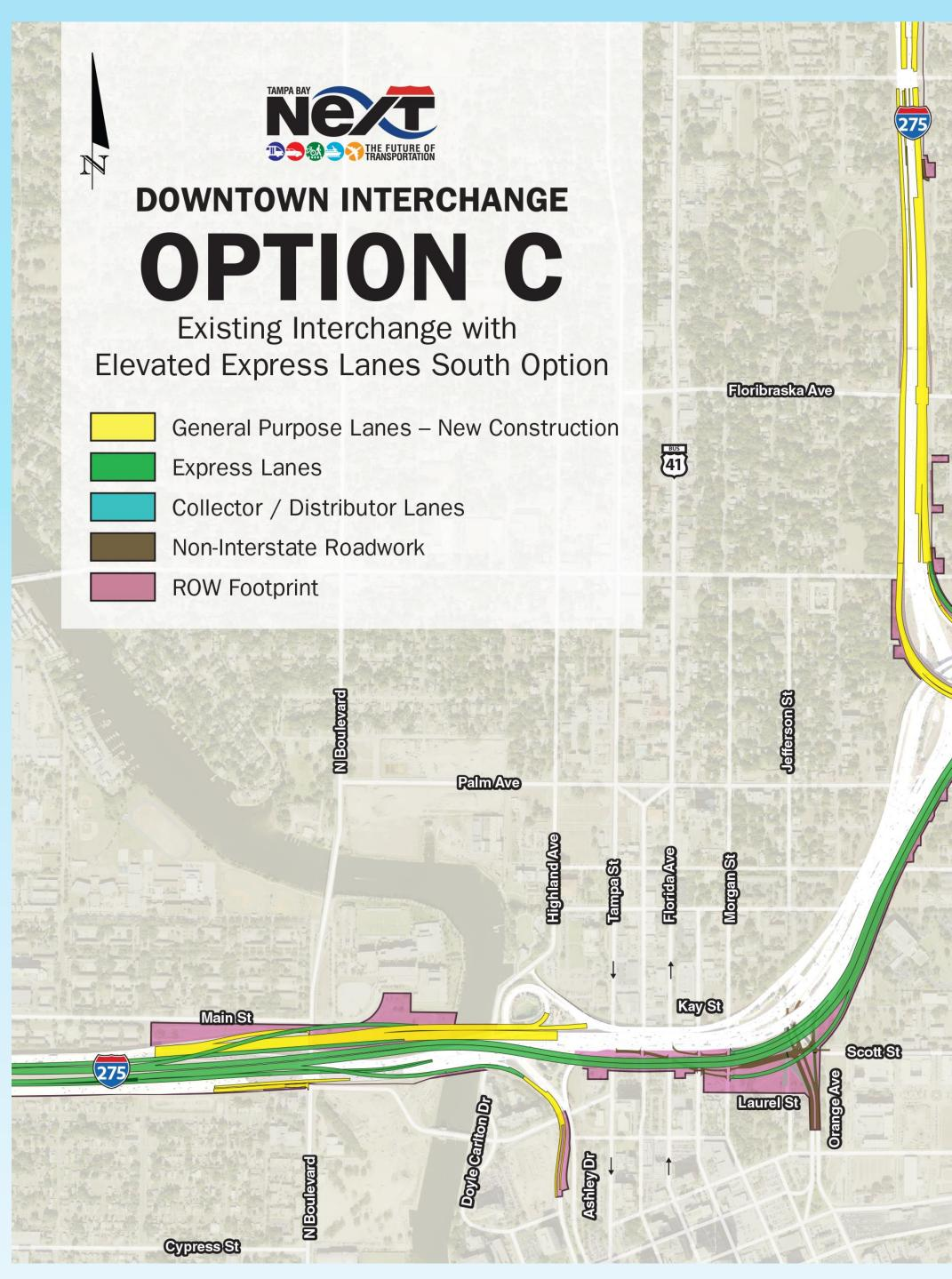
DRAFT: Subject to Change

The approximate Right of Way footprint is based on preliminary review of each concept and is subject to change as concepts are further refined and evaluated. Full evaluation of the concepts, including detailed Right of Way information, is part of the rigorous SEIS process. Concepts will be evaluated throughout 2018 and draft reports and information will be available at the December 2018 public workshop.





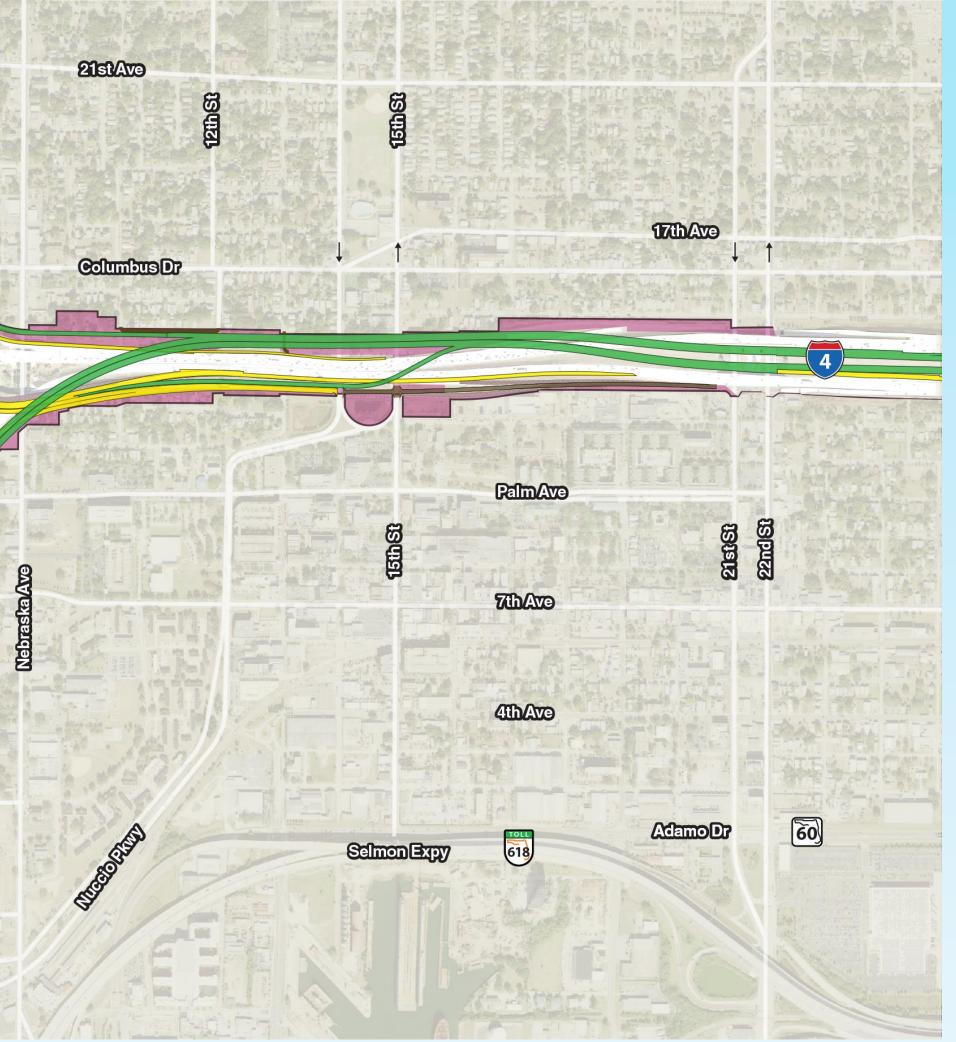






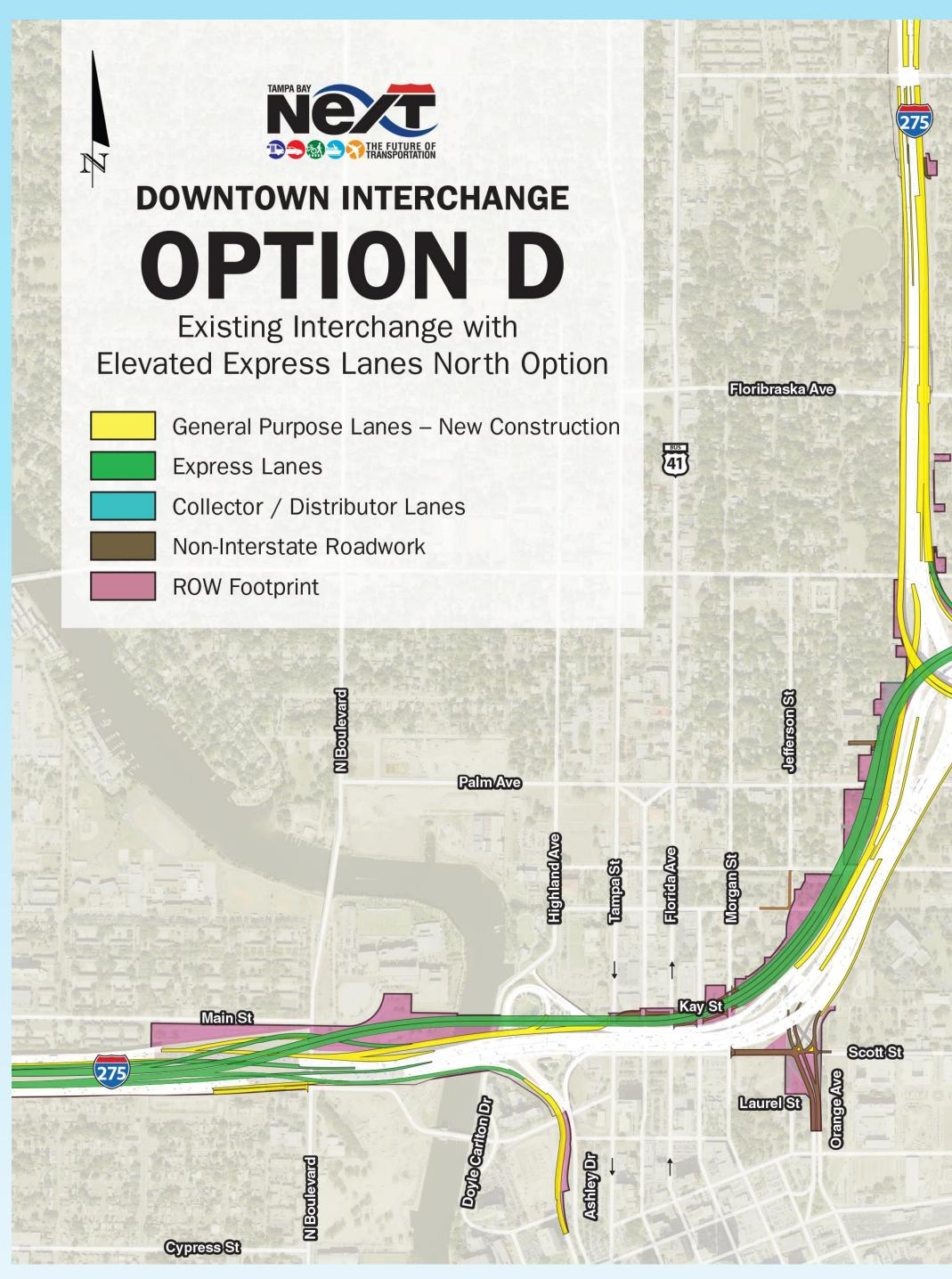
DRAFT: Subject to Change

The approximate Right of Way footprint is based on preliminary review of each concept and is subject to change as concepts are further refined and evaluated. Full evaluation of the concepts, including detailed Right of Way information, is part of the rigorous SEIS process. Concepts will be evaluated throughout 2018 and draft reports and information will be available at the December 2018 public workshop.











DRAFT: Subject to Change

The approximate Right of Way footprint is based on preliminary review of each concept and is subject to change as concepts are further refined and evaluated. Full evaluation of the concepts, including detailed Right of Way information, is part of the rigorous SEIS process. Concepts will be evaluated throughout 2018 and draft reports and information will be available at the December 2018 public workshop.

